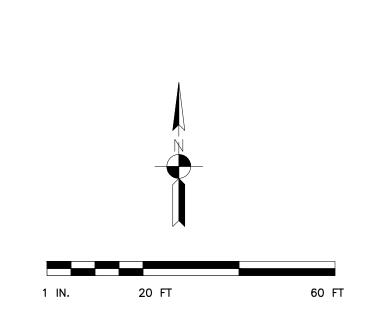
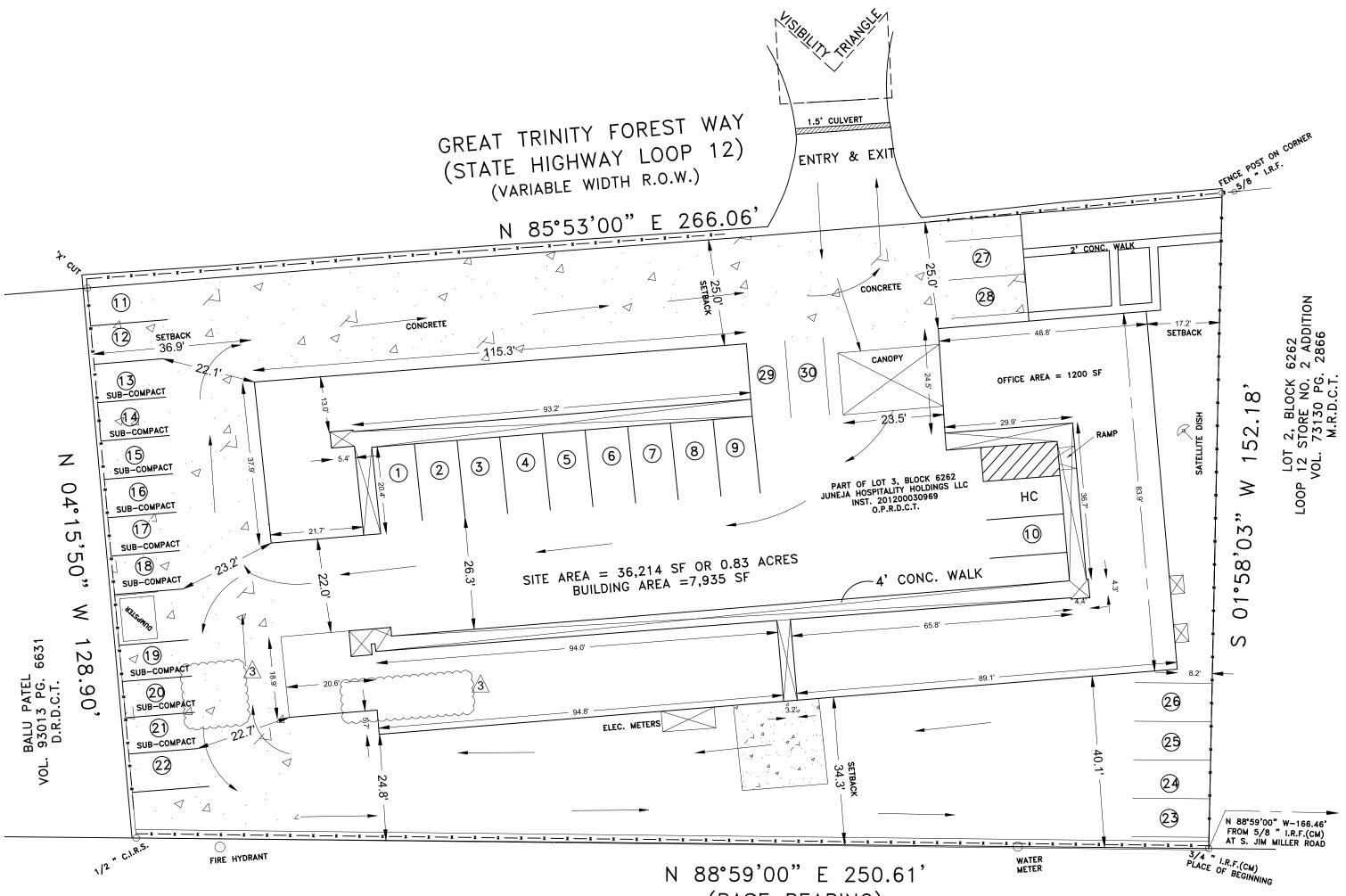
LEGEND		
	Concrete Pavement	
D.R.D.C.T	Deeds Records Dallas County, Texas	
M.R.D.C.T	Maps Records Dallas County, Texas	
O.P.R.D.C.T	Official Property Records Dallas County, Texas	
X	Fence Line	
I.R.F	IRON ROD FOUND	
C.I.R.S	CAPPED IRON ROD SET Stamped "Surveying Assoc"	
(C.M.)		
Thence according to city code		
Motel operation	on as per city's code / no	

EXISTING ZONING CR

MAPSCO	58
COUNCIL DISTRICT	8
SCHOOL DISTRICT	DI
CENSUS TRACT	01

W NSD 116.01





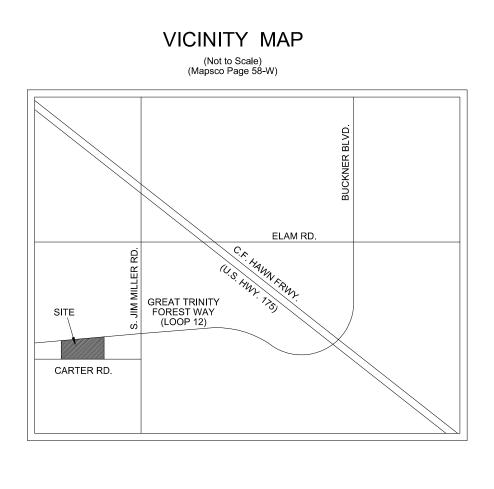


702

(BASE BEARING) CARTER ROAD (VARIABLE WIDTH R.O.W.)

PARKING TABLE

	REQUIRED PARKING	PROPOSED PARKING	
20 GREAT TRINITY FOREST WAY (STATE HIGHWAY LOOP 12) DALLAS, TEXAS	25- Regular Parking 1- Handicap Parking Total- 26	21- Regular Parking9- Compact Parking1- Handicap ParkingTotal- 31	



NOTES


- 1. Operational Motel consist of 25 rooms
- 2. Parking spaces 9'x18'
- 3. HC parking space with loading space
- 4. Provide ramp as per ADA requirement
- 5. Sub-compact parking spaces 7.5'X16' 6. Office (No meeting room) - 1200 SF
- 7. 20'x20' Visibility triangles
- 8. Dumpster with wood screening 6' height
- 9. Remove Pylon sign
- 10. Concrete parking lot
- 11. Relocate fence on Carter Road 12. Demolition as shown in plan

All the parking dimensions and Aisle widths as per City of Dallas parking and driveways handbook Table 11

REVISIONS: NOTES ADDED Rev 8.24.17 remove legal as per city code/no extended stay as per pamela Rev 9.21.17 dumpster relocation and changes in parking layout Rev 9.28.17 dumpster relocation and changes in parking layout Demolition as per plan and Relocation of fence on Carter Rd N S () Ш 7 PARVEZ MALIK, B.S,B.A ZONING CONSULTANT TEXAS REAL ESTATE LI S m







AY

17-12.03

AG

PROJECT #

SHEET NO:

CLASSIC INN MOTEL (OPERATING) ZONING CHANGE REQUEST FROM CR TO CR-SUP 7020 GREAT TRINITY FOREST WAY, DALLAS, DALLAS COUNTY, TEXAS

ZONING CASE NO. Z 167-330